WEST SUSSEX COUNTY COUNCIL

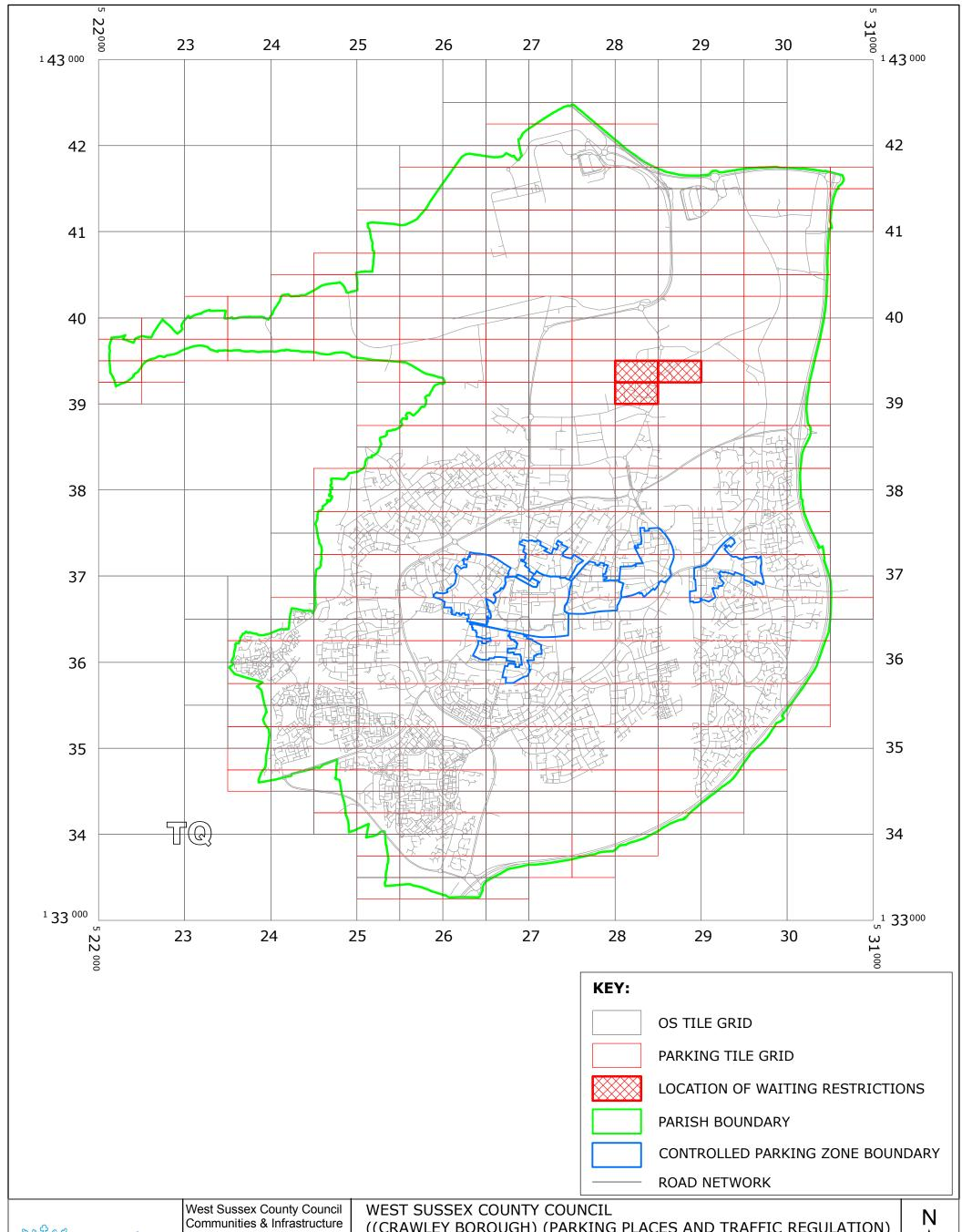
((CRAWLEY BOROUGH) (PARKING PLACES AND TRAFFIC REGULATION)

(CONSOLIDATION) ORDER 2010)

(GATWICK ROAD SERVICE ROAD AMENDMENT) ORDER 2015



### **CRAWLEY: LOCATION OF WAITING RESTRICTIONS**





West Sussex County Council Communities & Infrastructure The Grange Tower Street Chichester West Sussex PO19 1RH

((CRAWLEY BOROUGH) (PARKING PLACES AND TRAFFIC REGULATION)
(CONSOLIDATION) ORDER 2010)

(GATWICK ROAD SERVICE ROAD AMENDMENT) ORDER 2015

LOCATION OF WAITING RESTRICTIONS

SCALE: 1:40,000 DATE: 30/11/2015

#### **Crawley Borough - Key for Waiting Restrictions**

All areas over which the provision of the orders apply are defined by the shaded areas as shown on the following plans plus a contiguous area not indicated on the plans of verge and/or footway between the carriageway edge and the highway boundary. The plans in this schedule are based upon grid references of the Ordnance Survey National Grid defined by the OSGB 36 triangulation.

### Prohibition of waiting at any time



## WEST SUSSEX COUNTY COUNCIL ((CRAWLEY BOROUGH) (PARKING PLACES AND TRAFFIC REGULATION) (CONSOLIDATION) ORDER 2010) (GATWICK ROAD SERVICE ROAD AMENDMENT) ORDER 2015

West Sussex County Council in exercise of their powers under Sections 1 (1) 2 (1) and (2), 4 (2), 45, 46, 49 and 53 and Part IV of Schedule 9 of the Road Traffic Regulation Act 1984 "the Act" as amended and of all other enabling powers and after consultation with the chief officer of police in accordance with Part III of Schedule 9 to the Act hereby make the following Order:-

- 1. This Order shall come into operation on the 30<sup>TH</sup> day of November 2015 and may be cited as "West Sussex County Council ((Crawley Borough) (Parking Places and Traffic Regulation) (Consolidation) Order 2010) (Gatwick Road Service Road Amendment) Order 2015."
- 2. The "West Sussex County Council (Crawley Borough) (Parking Places and Traffic Regulation) (Consolidation) Order 2010" is hereby amended by the deletion from it of the plans specified in the First Schedule to this Order and the substitution of the plans attached in the Second Schedule to this Order.

### FIRST SCHEDULE Plans to be deleted

TQ2839SEN (Sheet Issue No.1) TQ2839SWN (Sheet Issue No. 2) TQ2839SWS (Sheet Issue No. 1)

SECOND SCHEDULE
Plans to be substituted
(as attached)

TQ2839SEN (Sheet Issue No. 2) TQ2839SWN (Sheet Issue No. 3) TQ2839SWS (Sheet Issue No. 2)

THE COMMON SEAL of WEST SUSSEX COUNTY COUNCIL was hereto affixed

the 24711

day of November 2015)

in the presence of:

 $\mathcal{I}$ 

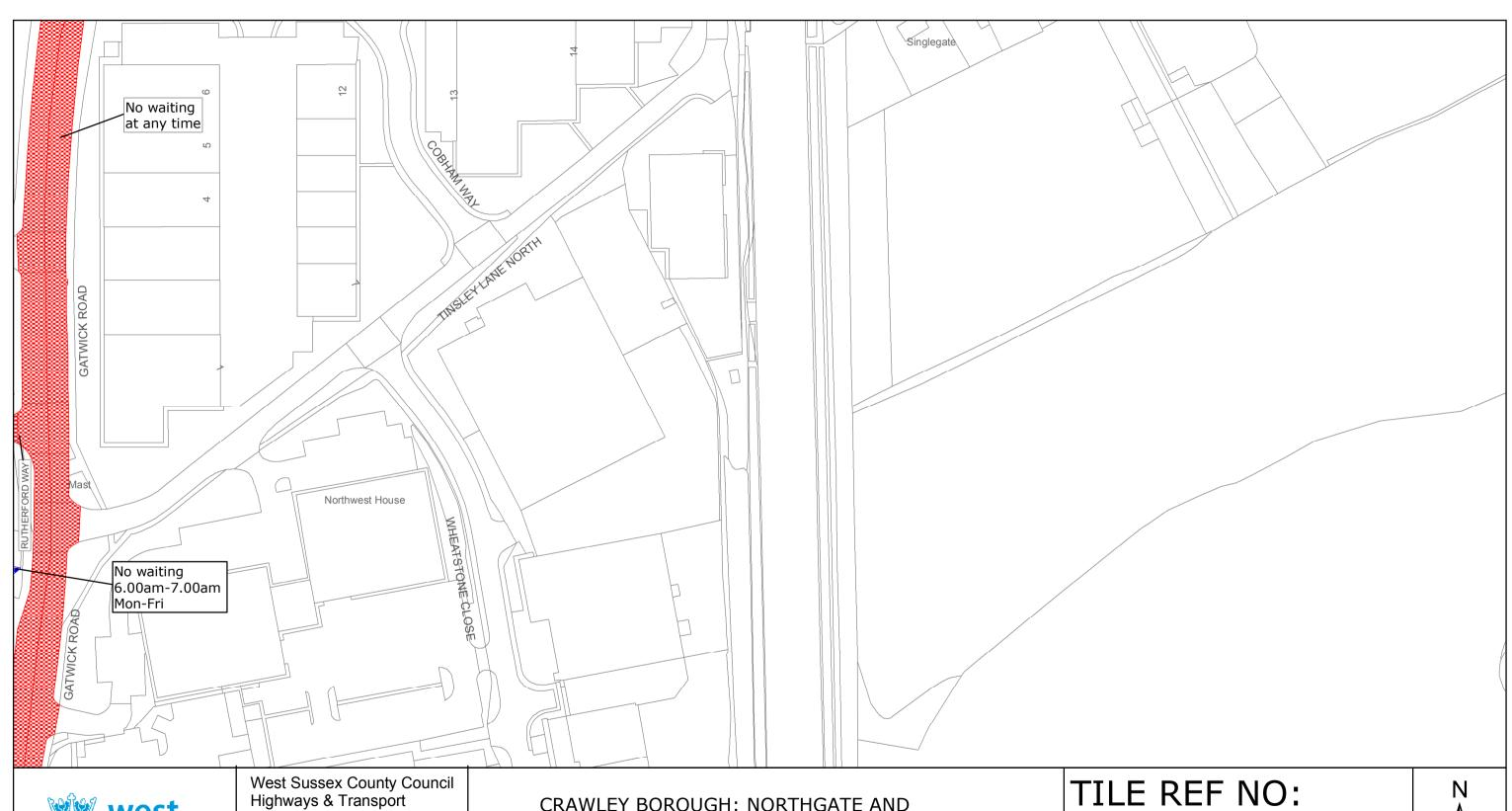
Authorised Signatory

(COMOUNT (O))

of 108 DELEGATED AUTHORITY

HEREBY CERTIFY THIS TO BE A TRUE COPY OF THE ORIGINAL DOCUMENT

Authorised Officer COUNTY COUNCIL WEST SUSSEX COUNTY COUNCIL



west sussex county council West Sussex County Council Highways & Transport The Grange Tower Street Chichester West Sussex PO19 1RH

CRAWLEY BOROUGH: NORTHGATE AND THREE BRIDGES WARDS

WAITING RESTRICTIONS

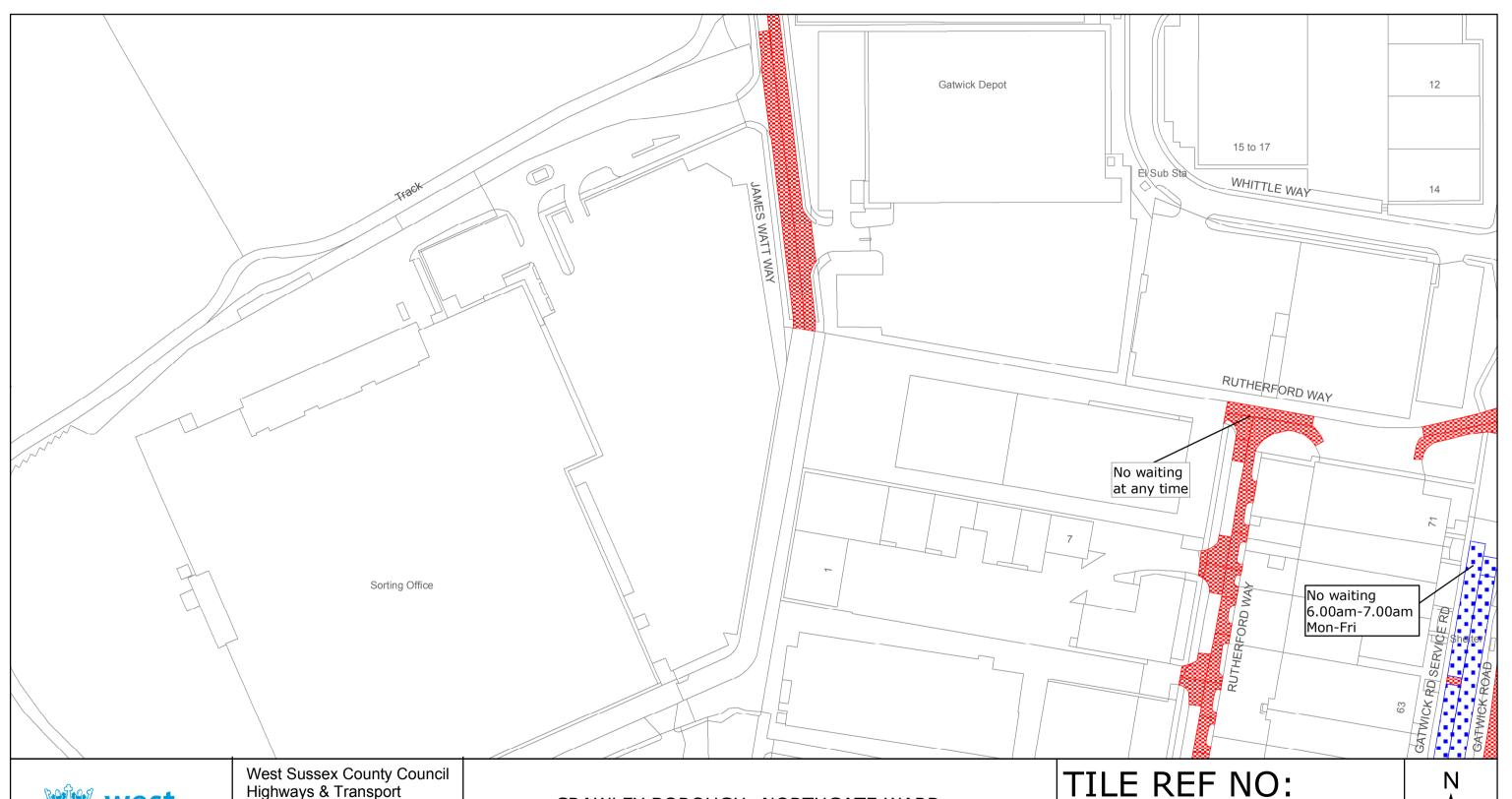
Reproduced from or based upon 2013 Ordnance Survey material with permission of the Controller of HMSO (c) Crown Copyright reserved.

Unauthorised reproduction infringes Crown copyright and may lead to prosecution or civil proceedings West Sussex County Council Licence No. 100023447

TILE REF NO: TQ2839SEN

SHEET ISSUE NO 2 SHEET ACTIVE FROM - 30/11/2015

SCALE: 1:1250 at A3 size





West Sussex County Council Highways & Transport The Grange Tower Street Chichester West Sussex PO19 1RH

CRAWLEY BOROUGH: NORTHGATE WARD

WAITING RESTRICTIONS

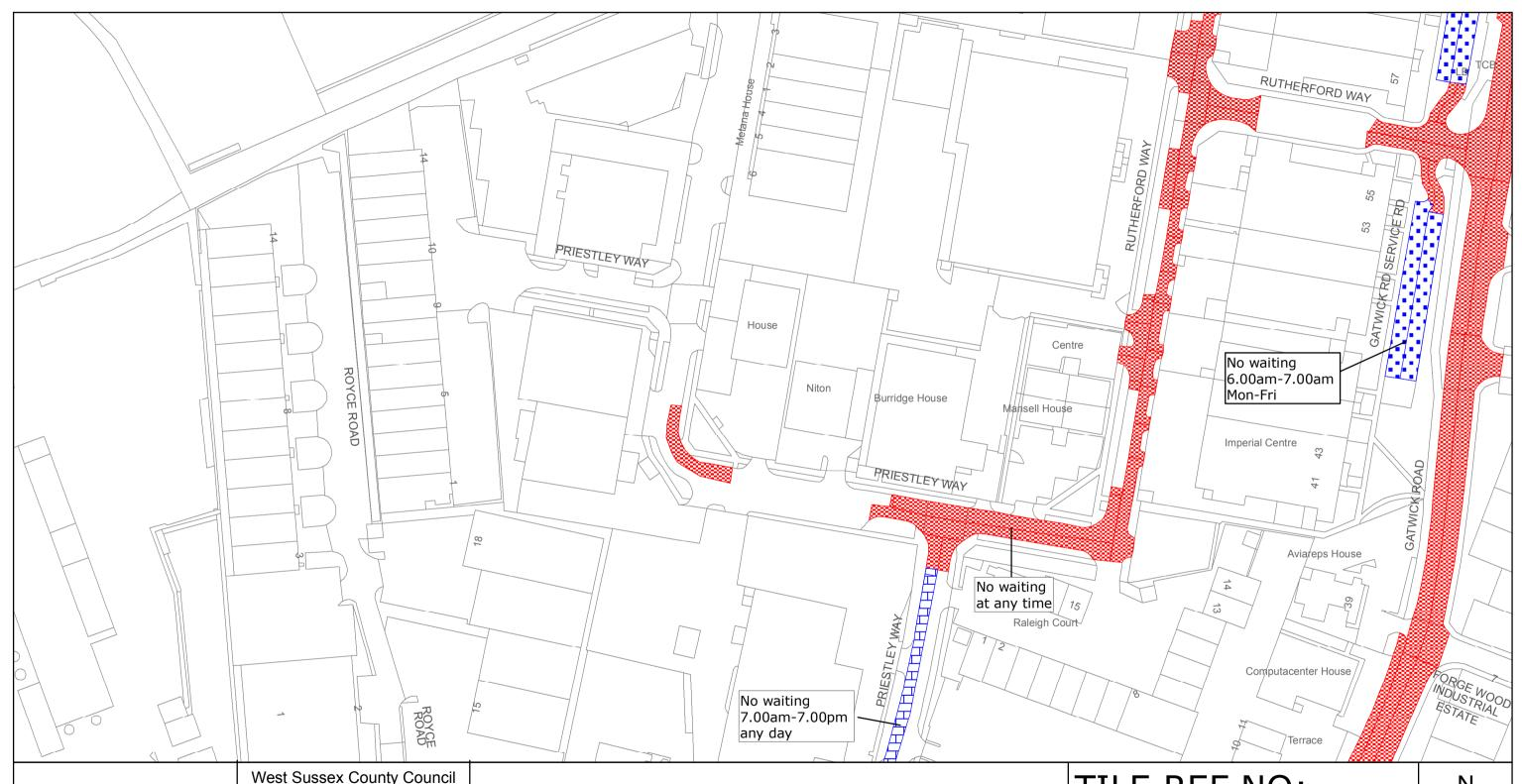
SHEET ISSUE NO 3
SHEET ACTIVE FROM - 30/11/2015

**TQ2839SWN** 

SCALE: 1:1250 at A3 size

Reproduced from or based upon 2013 Ordnance Survey material with permission of the Controller of HMSO (c) Crown Copyright reserved.

Unauthorised reproduction infringes Crown copyright and may lead to prosecution or civil proceedings West Sussex County Council Licence No. 100023447





West Sussex County Council
Highways & Transport
The Grange
Tower Street
Chichester
West Sussex

PO19 1RH

CRAWLEY BOROUGH: NORTHGATE AND THREE BRIDGES WARDS

WAITING RESTRICTIONS

Reproduced from or based upon 2013 Ordnance Survey material with permission of the Controller of HMSO (c) Crown Copyright reserved.

Unauthorised reproduction infringes Crown copyright and may lead to prosecution or civil proceedings West Sussex County Council Licence No. 100023447

# TILE REF NO: TQ2839SWS

SHEET ISSUE NO 2 SHEET ACTIVE FROM - 30/11/2015 SCALE: 1:1250 at A3 size